ONS - Create a Custom Dataset Navigation Instructions

From the Office for National Statistics (ONS) website, https://www.ons.gov.uk/ find the purple banner towards the top of the page.

Office for National Statistics		English (EN) Sympare.(CY Release calendar Methodology Media About Blog				
Home	Business, industry and trade	/ Economy	Employment and labour market	People, popul and communi		ng part in a ey?
earch for a key	word(s) or time ser	ies ID				Q
ensus 2	21 Data and a	nalysis from Census 2	2021			
Corona	virus (COV	ID-19)				
corona	1143 (000	10-10)				
Get the latest	data and analysis o	n coronavirus (COVID-	19) in the UK.			
<u>Get the latest</u>	<u>data and analysis o</u>	n coronavirus (COVID-	- <u>19) in the UK.</u>			
		in coronavirus (COVID-	- <u>19) in the UK.</u>			
/lain figu	Ires - <u>From our t</u>		Inflatior	1	GDP	
lain figu Employ	Ires - <u>From our 1</u> ment			5. Sec. 470	GDP Quarter on	Quarter
Aain figu Employ	IFES - <u>From our 1</u> ment t rate Une	lime series explorer	Inflatior	5. Sec. 470		
Aain figu Employ Employment Aged 16 to 64 seasonally ac (Nov 2022 - Ja	IFES - <u>From our 1</u> ment t rate Une 4 Age Ijusted adju an 2023) Jan	time series explorer employment rate d 16+ seasonally isted (Nov 2022 - 2023)	Inflatior CPIH 12-month	n rate	Quarter on	022
	IFES - <u>From our 1</u> ment t rate Une 4 Age Ijusted adju an 2023) Jan	ime series explorer employment rate d 16+ seasonally isted (Nov 2022 -	Inflation CPIH 12-month Feb 2023	n rate	Quarter on Oct - Dec 20	022

Click the Data and analysis from Census 2021 link.

On the next page, under the Census 2021 data heading, click on the Create a custom dataset link.



Census releases

Find Census 2021 data for different areas.

1

On the following page, there is a selection of population types to choose from, with a description of each.

Select the appropriate population type for your needs and click the green continue button at the bottom of the page.

Depending on your choice, a range of variables will be available to select from which you can build a dataset.

0	Households Either one usual resident living alone or a group of people who share cooking and living facilities, where that group includes at least one usual resident.
0	Household reference persons A person who serves as a reference point, mainly based on economic activity, to characterise a whole household.
0	Usual residents in communal establishments A usual resident who lives in a place that provides managed full-time or part-time supervision of residential accommodation such as a university hall of residence, care home or prison.
0	Usual residents in households A person who usually lives in England or Wales, and in a household.
۲	Usual residents The main population base for census statistics. It includes people usually living in England and Wales and excludes non-UK born short-term residents and visitors.

For the remainder of this example, we will be constructing an ethnic group by age custom dataset. We will be selecting usual residents, as this is the main population base for census statistics.

The next page will show you several options.

You will notice at towards the top of the page there is a green box showing how many areas are available, this may change throughout the process. The number will change depending on the adjustments made to the area type and the coverage that is selected.

When the variables are selected, this will show how many areas are available out of a total, because some of the areas will be unavailable due to statistical disclosure control measures to protect personal data.

We will now look at changing the area type; click on the **Change** link within the red circle in the image below.

Custom dataset

Variables		
Population type	Usual residents	
Area type	Lower tier local authorities	Change
Coverage	England and Wales	Change

From here, you will be presented with a list of all available area types.

When selecting an area, you will see a description of that area. Choose the area type that you are interested in and then click the green continue button at the bottom of the page.

Area type

Sel	ect area type
0	England and Wales (1)
0	Countries (2)
0	Regions (10)
0	NHS England regions (8)
0	Local health boards (8)
0	Integrated care boards (43)
0	Sub-integrated care board locations (107)
\bigcirc	Upper tier local authorities (174)
۲	Lower tier local authorities (331)
	Lower tier local authorities provide a range of local services. There are 309 lower tier local authorities in England made up of 181 non-metropolitan districts, 59 unitary authorities, 36 metropolitan districts and 32 London boroughs (including City of London). In Wales there are 22 local authorities made up of 22 unitary authorities.
0	Westminster Parliamentary constituencies (573)
0	Electoral wards and divisions (7,638)
0	Middle layer Super Output Areas (7,264)
0	Lower layer Super Output Areas (35,672)
0	Output Areas (188,880)



Next, we will look at changing the coverage. By default, the coverage will be set to England and Wales. Click on the **Change** link in the "coverage" row to begin.

The first option will select all your chosen area type within England and Wales. To narrow the coverage, you can select by searching for the name of the specific location you want, or by selecting all areas within a larger area.

Coverage

Select the geography you would like your dataset to cover

- All lower tier local authorities within England and Wales
- Search for lower tier local authorities by name
- Select all lower tier local authorities within a larger area



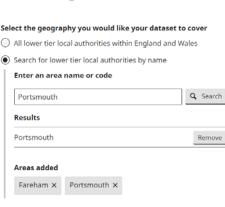
Coverage

For this example, if you select "Search for lower tier local authorities by name," a search box will appear.

Type in the area you are looking for and click search.

A list of results will appear with an add button. When you have found your desired area, click the grey "add" button and your selection will be moved into the "added areas section."

You can use this function multiple times to add further areas to your dataset.



Select all lower tier local authorities within a larger area



If instead you choose "**Select all lower tier local authorities within a larger area**" you will be presented with a dropdown box and a search box.

The dropdown box will allow you to select a larger area type from where the area type you've selected can be found.

For this example, we will be using regions. You can use the search box here to find a specific region. Using the add button will then include that region in your dataset.

You can repeat this process to add multiple regions or larger areas. Once done, click the continue button.

Coverage

Select the geography you would like your dataset to cover

- O All lower tier local authorities within England and Wales
- Search for lower tier local authorities by name
- Select all lower tier local authorities within a larger area

Regions	~
Enter an area name or code	
East Midlands	Q Search
Results	
East Midlands	Remove
Area added East Midlands ×	

Now that you have adjusted the geography by area type and coverage to meet your needs and preferences, you can begin to start adding the variables you wish to include in your dataset.

To begin, start by clicking the green "**Add Variable**" button as shown on the screenshot below:

Custom dataset

Variables		
Population type	Usual residents	
Area type	Lower tier local authorities	Change
Coverage	East Midlands	Change

From here, you will be presented to a page that gives you the option to either **Search for a variable** of your choice or choose to **Browse available variables**.

Add variables

	Data in some geographic areas may not be available if you increase the number of variables.				
Se	elect to search or browse variables				
C)Search for a variable				
	Enter a variable name				
	ethnic group Q Search				
l	✓ Ethnic group Add				
l	The ethnic group that the person completing the				
l	census feels they belong to. This could be based on				
l	their culture, family background, identity or physical				
l	appearance. Respondents could choose one out of 19				
1	tick-box response categories, including write-in				
	response options.				
1					

O Browse available variables



If you choose to search for a variable by name, after clicking the search button any relevant variable should appear with a grey "add" button next to it.

You can see a description of what this variable covers by clicking on the blue arrow next to the name. This has been highlighted on the Image above.

Alternatively, you can browse through the list of all available variables. Upon selecting this, a list of variables in alphabetical order will be visible. From here, the process of selecting and adding a variable you want is the same.

To proceed with your first variable, click continue. At this stage, it is also possible to add more than one variable should you choose to do so.

Add variables

Data in some geographic areas may not be available if you increase the number of variables.			
Select to search or browse variables			
O Search for a variable			
Browse available variables			
> Age	Add		
> Age of arrival in the UK	Add		
> Country of birth	Add		
> Country of birth (extended)	Add		
> Disability	Add		
> Distance travelled to work	Add		
> Economic activity status	Add		
> Economic activity status last week	Add		
> Employment history	Add		
> Ethnic group	Add		

After you have added your first variable, you will be presented with a page that displays a summary of your current dataset.

Next, you can either download your current dataset, choose to add further variables (subject to disclosure control), or choose to remove a variable you no longer need.

If you wish to add or remove variables, then click on the "Add or remove variable" button towards the end of your current dataset summary.

If you are ready to download the dataset, you can select the green "Get the data" button.

All 35 areas available

Variables

Coverage E. Ethnic group 8	ower tier local authorities ast Midlands categories	<u>Change</u> Change
Ethnic group 8		Change
5 .	categories	
		Change
- - - -	 Asian, Asian British or Asian Welsh Black, Black British, Black Welsh, Caribbean or African Mixed or Multiple ethnic groups White: English, Welsh, Scottish, Northern Irish or British White: Irish White: Gypsy or Irish Traveller, Roma or Other White Other ethnic group Does not apply 	

To add another variable, repeat the process on pages 6-7.

Please note that as you add more variables, the number of areas available that you can view this dataset for may be reduced, due to disclosure control measures that are in place to <u>protect personal data</u>. You may see a message like the one below:

Add or remove variables



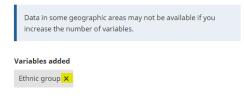
If this happens you can still download the dataset for the available areas, or you can choose to remove a variable or reduce the number of categories within a specific variable to enable you to download the data for all the areas you require.

In the example below, by only including the variables "age" and "ethnic group" the data is not disclosive at the geography selected, so it is possible to download the data for all the required areas.

Variables			
Population type	Usual residents		
Area type	Lower tier local authorities	Change	
Coverage	East Midlands	Change	
Age	6 categories	Change	
	 Aged 15 years and under 		
	Aged 16 to 24 years		
	Aged 25 to 34 years		
	 Aged 35 to 49 years 		
	 Aged 50 to 64 years 		
	Aged 65 years and over		
Ethnic group	8 categories	Change	
	Asian, Asian British or Asian Welsh		
	 Black, Black British, Black Welsh, 		
	Caribbean or African		
	 Mixed or Multiple ethnic groups 		
	 White: English, Welsh, Scottish, Northern 		
	Irish or British		
	• White: Irish		
	White: Gypsy or Irish Traveller, Roma or Orbox White		
	Other White Other ethnic group		
	Other ethnic group Does not apply		

To **remove a variable**, simply click on the small "x" that is displayed next to the label of the selected variable and click continue. This is shown highlighted on the image below:

Add or remove variables



To provide more or less detail for any variable you have included, select 'Change' next to that variable.

Variables

Usual residents	
Lower tier local authorities	Change
East Midlands	Change
6 categories	Change
Aged 15 years and underAged 16 to 24 years	
	Lower tier local authorities East Midlands 6 categories • Aged 15 years and under

The Age variable has a range of detail available, from 2 to 101 categories, depending on the geography and other variables included in your datatset.

۸ao	Aged 44 years
Age	Aged 45 years
	Aged 88 years
Select the number of categories	Aged 89 years
-	Aged 90 years and over
O 2 categories	Show all 91 categories
Aged 49 years and under	101 categories
Aged 50 years and over	Aged under 1 year
O 3 categories	Aged 1 year
Aged 15 years and under	Aged 2 years
Aged 16 to 64 years	
Aged 65 years and over	Aged 48 years
Aged of years and over	Aged 49 years
O 3 categories	Aged 50 years
Aged 15 years and under	Aged 98 years
Aged 16 to 49 years	Aged 99 years
Aged 50 years and over	Aged 100 years and over
O 3 categories	Show all 101 categories
Aged 24 years and under	
Aged 25 to 49 years	Continue
Aged 50 years and over	

Select the level of detail you are inetersted in, and click the green **Continue** button.

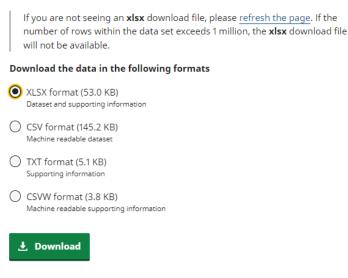
The dataset summary page will be updated to show if all areas are still available or not. You can decide to keep the changes or make further changes to the level of detail for each variable as required.

Custom dataset

All 35 areas available Variables		
Area type	Lower tier local authorities	Change
Coverage	East Midlands	Change
Age	101 categories • Aged under 1 year • Aged 1 year • Aged 2 years	Change

Once you have chosen the geography and variables you require, you can download the dataset you have just created. To do this, select the green "**Get the data**" button at the end of the data summary page. This will then bring you to a page where you can select your format for downloading the data.

Get the data



Click the green "**Download**" button to download the file. Alternatively, you can get a unique link to the dataset to share or use to return to your dataset at a later date.

Dataset link

Bookmark or copy the link to return to this dataset

ons.gov.uk/datasets/create/filter-outputs/3c3c3574-259e-45f7-845d-8a10d694ab30 Copy link